# **OP TEVARA SIN 12**

FROM:<sup>\$33(a)(ii)</sup>

### OPSUM OP TVSN 12 AS AT DTG: 21 0500DE JUL 10

### PRECEDENCE: IMMEDIATE

SER	SUBJECT	DETAIL
1	TYPE OF OPERATION	s33(a)(ii)
2	TARGET	s33(a)(ii)
3	DTG OF OPERATION	20 0500DE - 21 0500DE JUL 10
4	LOCATION OF OPERATION	s33(a)(ii) LOC MGRS 41S QR 7318 6461
	(GRID & DESCRIPTION)	s33(a MAIN MGRS 41S QR 7236 6452
		MGRS 42S QR 730 650
		MGRS 41S QR 7240 6401
		\$33(a)(ii) MGRS 41S QR 718 625
		MGRS 418 QR 715 626
		MGRS 41S QR 7122 6333
-		MGRS 41S QT 7231 6230
5	SUMMARY OF OPERATION	66B INSERTED DURING POD INTO THE W
		SWK REGION IVO GUMBAD. AT 0445DE AN
		INS SPOTTER IVO <b>MGRS 41S QR 73218 64701</b> WAS PID COORDINATING OFFENSIVE
		OPERATIONS AGAINST TFB66, ENGAGED
		BY \$33(a)(ii) AND EKIA.
		AT 0730DE TF66-B COMMENCED THE
		CLEARANCE OF GONBAD (GUMBAD)
		VALLEY, W SWK.
		AT 0945DE <sup>s33(a)(ii)</sup> SUGGESTED THAT
		A LARGE NUMBER OF INS WERE LOCATED
		AT MGRS 41S QR 734 637. \$33(a WAS
		MANOEUVRED IOT INTERDICT THIS
		GROUP, ON ESTABLISHING INTERDICTION POSNS WAS ENGAGED FROM
		MULTIPLE LOCATIONS IN A STAND-OFF
		ATTACK. NO TIC WAS DECLARED DUE TO
		THE HARASSING NATURE OF THE FIRE.
		AT 1100DE AND \$33(a)(ii) IVO
		MGRS 41S QR 725 625 WERE
		SIMULTANEOUSLY ENGAGED FROM
		MULTIPLE LOCATIONS. THE FIRE FROM
		THESE POSNS WAS VERY EFFECTIVE AND

		SUPPRESSED \$33 AND \$33 UNTIL \$33(
		a)(‡) <sub>O</sub>
		NEUTRALISE INS POSN AT MGRS 41S QR
		737 627 AT 1149DE. AT THIS POINT ALL INS
		POSNS WERE ENGAGING <sup>S33(a)(ii)</sup>
		AT <b>1143DE</b> WAS ENGAGED FOR A
		SUSTAINED PERIOD OF TIME FROM INS
		POSN IVO <b>MGRS 41S QR 712 644</b> . AT <b>1401DE</b> INS POSN WAS ENGAGED <sup>\$33(a)(ii)</sup>
		INS FOSIN WAS ENGAGED
		AT <b>1500DE</b> <sup>\$33(a)(ii)</sup> COMMENCED <sup>\$33(a)(ii)</sup> WITH 8
		GONBAD (GUMBAD) ELDERS. MEDCAP
		AND \$33(a)(ii) WAS
		CONDUCTED <sup>\$33(a)(ii)</sup> .
		AT <b>1511DE</b> THE GROUND TIC WAS CLOSED.
		AT 1640DE <sup>\$33(a)(ii)</sup> QUESTIONED 4 X MALES
		ON THE ADVICE OF \$33(a)(ii) . AS THEY
		BELIEVED THESE MALES WERE INVOLVED
		IN THE DAYS TICS AGAINST TF66-B. THESE
		4 X MALES WILL BE s33(a)(ii)
		AT <b>1807DE</b> <sup>\$33(a)(ii)</sup> WERE ENGAGED TO THE
		WEST BY SAF IVO MGRS 41S QR 724 650. THE TIC CLOSED AT 1820DE. NIL EKIA.
		THE TIC CLOSED AT 1820DE. NIL EKIA.
		AT <b>1827DE</b> MULTIPLE INS POSNS ENGAGED
		TO THE EAST IVO GUNBAD
		RESULTING IN 4 X EKIA. TIC CLOSED AT
		1923DE.
6	ISAF PERSONNEL	TF66 & s33(a)(iii)
	INVOLVED	
7	OTHER FRIENDLY FORCES	s33(a)(iii)
	INVOLVED	c33(2)/iii)
8	FR MILITARY HARDWARE	s33(a)(iii)
9 10	FR CASUALTIES/EVACUEES ENEMY FORCES INVOLVED	NIL APPROX 10
10	ENEMY FORCES INVOLVED ENEMY MILITARY	NIL
11	HARDWARE	
12	ENEMY	5 x CONFIRMED EKIA. s33(a)(ii)
·-	CASUALTIES/EVACUEES/	WERE CONDUCTED BY
	CAPTURED PERSONS	s33(a)(ii) BUT COULD NOT CONFIRM ANY
1		FURTHER EKIA OR EWIA.
		1
12		
13 14	CIVILIANS INVOLVED CIVPOL/PROVOST	8 LOCAL LEADERS DURING <sup>\$33(a)(ii)</sup>

	INVOLVEMENT	
15	MEDIA	NIL
	INVOLVEMENT/INFORMED	
16	ACTION TO DATE (TO INCLUDE WHEN/WHERE/TO WHOM THE HANDOVER OF THE CAPTURED PERSON OCCURRED)	THE <sup>\$33(a)(ii)</sup> ADVISED TF66-B OF 4 X MALES THEY IEVED TO BE INS INVLOVED IN THE DAY'S TICS. THESE 4 X MALES WILL BE <sup>\$33(a)(ii)</sup>
17	FUTURE INTENTIONS	TF66B WILL CONTINUE THE CLEARANCE         TASK AT FIRST LIGHT WHICH WILL         INCLUDE THE EXPLOITATION OF \$33(a)(ii)         . THE INTENT OF THE         CLEARANCE IS TO SET THE CONDITIONS         FOR AN \$33(a)(iii)         IVO GUMBAD         OR TARAWA. LOCAL ATMOSPHERICS WILL         DICTATE THE LOCATION AND TIMING. A         WALK-ON TO A KNOWN CACHE LOCATION         WILL BE CONDUCTED WITH \$33(a)(ii)         TF66-B         WILL CONTINUE TO MONITOR INT         REPORTING AND POSTURE FOR A         (TBC).
18	EFFECT DESIRED	TF66B HAS EFFECTIVELY DISRUPTED INS SAFE-HAVENS IVO GUMBAD IOT <sup>\$33(a)(ii)</sup>
19	T/SSE	NIL.
20	DETAINED	NIL
21	DOCEX/CELLEX/MEDEX	NIL.
22	EXPLOSIVES/WEAPONS	NIL.
23	REMARKS	THERE WAS NO CIVCAS, COLLATERAL DAMAGE, ROE OR TARGETING ISSUES IDENTIFIED DURING THIS OPERATION AND IT WAS CONDUCTED IAW THE DIRECTION GIVEN IN THE COMISAF TACTICAL DIRECTIVE. THIS OPERATION IS ONGOING.

## **OP TEVARA SIN 12**

FROM: B66

### OPSUM OP TVSN 12 AS AT DTG: 22 0500DE JUL 10

### PRECEDENCE: IMMEDIATE

SER	SUBJECT	DETAIL
1	TYPE OF OPERATION	s33(a)(ii)
2	TARGET	s33(a)(ii)
3	DTG OF OPERATION	21 0500DE - 22 0500DE JUL 10
4	LOCATION OF OPERATION	s33(a)(ii) LOC MGRS 41S QR 7318 6461
	(GRID & DESCRIPTION)	s33(a)(ii) MGRS 41S QR 7236 6452
		<sup>s33(a)(ii)</sup> MGRS 42S QR 730 650
		MGRS 41S QR 7240 6401
		s33(a)(ii) MGRS 41S QR 718 625
		s <sup>33</sup> (a)(ii) MGRS 418 QR 715 626
		MGRS 41S QR 7122 6333
		MGRS 418 QT 7231 6230
5	SUMMARY OF OPERATION	XT 0614DE <sup>\$33(a)(ii)</sup> OBS 5 X MAM POSSIBLY IFTING CACHE AT MGRS 41S QR 727 646. (ii)
		AT 0622DE $s33(a)(ii)$ EXPLOITED POSSIBLE CACHE IVO <b>3MGRS 41S QR 719 619</b> . THE SEARCH WAS COMPLETED AT 0719DE WITH NSTR. ( a AT 0825DE) $s33(a)(ii)$ CONDUCTED AN UNSUCCESSFULE)(WALK-ON ATTEMPT TO
		AT       1023DE       \$33(a)(ii)       COMPLETED       THE         CLEARANCE       OF       \$33(a)(ii)       , \$33(a)(ii)       AND         \$33(a)(ii)       THIS       RESULTED       IN       1       X       DETAINEE         WHO       WAS       IN       FOSSESSION OF AN ICOM.       \$33(a)(ii)       S33(a)(ii)       AND         S3(a)(ii)       THIS       RESULTED       IN       1       X       DETAINEE         WHO       WAS       IN       FOSSESSION OF AN ICOM.       \$33(a)(ii)       AND         CONDUCTED       A       SHURA       IVO       MGRS       418         QR       718       625.       DESPITE       30-40       PERS       ARRIVING         INITIALLY, THERE       WAS       NIL       ATTENDANCE       AT       THE       BEGINNING       OF       THE       SHURA,       (ii)         AT       1042DE       5       X       LN       ARRIVED       FOR       \$33(a)         SHURA.       (ii)       AT       1220DE       \$33(a)       DETAINED       1       X       POI IVO         (ii)       INDICATING       INTALLY       INTALLY       INTALY       INTALY       INTAL

		MGRS 41S QR 718625 DESCRIBED AS NOT FM THIS AREA. POI DESCRIBED HIMSELF AS A RELIGIOUS LEADER AND ADMITTED TO BEING TALIBAN AND NOT FROM THIS AREA. POI WAS RELEASED AT 1332DE. AT 1343DE <sup>\$33(a)(ii)</sup> DECLARED A TIC AS THEY WERE ENGATORED WITH EFFECTIVE SAF FROM THE NNE. AT 1412DE \$33(a)(ii) BY <sup>\$3(a)(ii)</sup> \$33(a)(iii) 3 X \$33(a)(ii) MGRS 41S QR 73100 66070, MRGS 41S QR 70824 61417, AND MGRS 41S QR 70458 60955. \$33(a) ENGAGED WITH \$ \$33(a)(iii) SITU AND WEATHER. NIB CIVCAS INCIDENTS. AT 1747DE \$33(a)(ii) DECLARED. ALL C/ ENGAGED BY HEAVY FIRE. \$33(a)(ii) AND \$33(a)(ii) PROCEEDED TO TIC LOC IVO MGRS 41S QR 744 633. TIC DECLARED CLOSED AT 2030DE. NIL CIVCAS OR PROPERTY DAMAGE INCIDENTS. \$33(a)(ii), \$33(a)(iii), \$33(a)(iii)
		s33(a)(ii)
6	ISAF PERSONNEL INVOLVED	TF66, s33(a)(iii)
7	OTHER FRIENDLY FORCES INVOLVED	s33(a)(ii)
8	FR MILITARY HARDWARE	s33(a)(ii)
9	FR CASUALTIES/EVACUEES	NIL
10	ENEMY FORCES INVOLVED	NIL
11	ENEMY MILITARY HARDWARE	NIL
12	ENEMY CASUALTIES/EVACUEES/ CAPTURED PERSONS	3 X EKIA POSSIBLE s33(a)(ii) , NOT CONFIRMED THOUGH. s33(a s33(a)(ii) CONFIRMED NO-ONE )(WALKED AWAY FROM THE POINT OF IMPACT.

BEING EXTRACTED TO MNBTK         13       CIVILIANS INVOLVED       5 LOCAL LEADERS DURING SHURA         14       CIVPOL/PROVOST INVOLVEMENT       NIL         15       MEDIA INVOLVEMENT/INFORMED       NIL         16       ACTION TO DATE (TO INCLUDE WHEN/WHERE TO WHOM THE HANDOVER OF THE CAPTURED PERSON OCCURRED)       FOLLOWING       \$33(a)(ii)         17       FUTURE INTENTIONS       FOLLOWING       \$33(a)(ii)         18       EFFECT DESIRED       TF66B HAS EFFECTIVELY DISRUPTED INS			1 s33(a)(ii) ARE
13       CIVILIANS INVOLVED       5 LOCAL LEADERS DURING SHURA         14       CIVPOL/PROVOST INVOLVEMENT       NIL         15       MEDIA INVOLVEMENT/INFORMED       NIL         16       ACTION TO DATE (TO INCLUDE WHEN/WHERE/TO WHOM THE HANDOVER OF THE CAPTURED PERSON OCCURRED)       FOLLOWING       \$33(a)(ii)         17       FUTURE INTENTIONS       FOLLOWING       \$33(a)(ii)         17       FUTURE INTENTIONS       FOLLOWING       \$33(a)(ii)         17       FUTURE INTENTIONS       FOLLOWING       \$33(a)(ii)         18       EFFECT DESIRED       TF66B HAS EFFECTIVELY DISRUPTED INS SAFE-HAVENS IVO GUMBAD TO PROTECT			
14       CIVPOL/PROVOST INVOLVEMENT       NIL         15       MEDIA INVOLVEMENT/INFORMED       NIL         16       ACTION TO DATE (TO INCLUDE WHEN/WHERE/TO WHOM THE HANDOVER OF THE CAPTURED PERSON OCCURRED)       FOLLOWING       \$33(a)(ii)         17       FUTURE INTENTIONS       FOLLOWING       \$33(a)(ii)         17       FUTURE INTENTIONS       FOLLOWING       \$33(a)(ii)         17       FUTURE INTENTIONS       FOLLOWING       \$33(a)(ii)         18       EFFECT DESIRED       TF66B HAS EFFECTIVELY DISRUPTED INS SAFE-HAVENS IVO GUMBAD TO PROTECT	12	CIVILIANS INVOLVED	
INVOLVEMENT         15       MEDIA INVOLVEMENT/INFORMED         16       ACTION TO DATE (TO INCLUDE WHEN/WHERE/TO WHOM THE HANDOVER OF THE CAPTURED PERSON OCCURRED)         17       FUTURE INTENTIONS         FOLLOWING       \$33(a)(ii)         \$33(a)(ii)       TF66B WILL CONTINUE THE CLEARANCE OF AREAS OF INTEREST IVO GUMBAD. THIS INCLUDES THE EXPLOITATION OF \$33(a)(ii)         .       CAVE 4000CATIONS THAT WERE DISCOVERED THROUGHOUT 21 JUL 10 WILL ALSO BE SEARCHED. THE INTENT OF THE CLEARANCE IS TO FURTHER DISRUPT POSSIBLE INS POSITIONS AND ACTIVITIES IN THE GUMBAD VALLEY. THIS WILL ALSO SET THE CONDITIONS FOR \$33(a)(iii)         WILL ALSO SET THE CONDITIONS FOR S33(a)(iii)       IVO GUMBAD OR TARAWA. LOCAL ATMOSPHERICS WILL DICTATE THE LOCATION AND TIMING FOR SHURAS.         18       EFFECT DESIRED       TF66B HAS EFFECTIVELY DISRUPTED INS SAFE-HAVENS IVO GUMBAD TO PROTECT			
15       MEDIA INVOLVEMENT/INFORMED       NIL         16       ACTION TO DATE (TO INCLUDE WHEN/WHERE/TO WHOM THE HANDOVER OF THE CAPTURED PERSON OCCURRED)       FOLLOWING       \$33(a)(ii)         17       FUTURE INTENTIONS       FOLLOWING       \$33(a)(ii)         17       FUTURE INTENTIONS       FOLLOWING       \$33(a)(ii)         17       FUTURE INTENTIONS       FOLLOWING       \$33(a)(ii)         18       EFFECT DESIRED       TF66B HAS EFFECTIVELY DISRUPTED INS SAFE-HAVENS IVO GUMBAD TO PROTECT	14		INIL
INVOLVEMENT/INFORMED         16       ACTION TO DATE (TO INCLUDE WHEN/WHERE/TO WHOM THE HANDOVER OF THE CAPTURED PERSON OCCURRED)         17       FUTURE INTENTIONS         FOLLOWING       \$33(a)(ii)         S33(a)(ii)       TF66B WILL CONTINUE THE CLEARANCE OF AREAS OF INTEREST IVO GUMBAD. THIS INCLUDES THE EXPLOITATION OF \$33(a)(ii)         .       CAVE         .       CONTINNE         .       CAVE <tr< th=""><th>15</th><th></th><th>NII</th></tr<>	15		NII
16       ACTION TO DATE (TO INCLUDE WHEN/WHERE/TO WHOM THE HANDOVER OF THE CAPTURED PERSON OCCURRED)         17       FUTURE INTENTIONS         17       FUTURE INTENTIONS         FOLLOWING       \$33(a)(ii)         \$33(a)(ii)       \$33(a)(ii)         CLEARANCE OF AREAS OF INTEREST IVO GUMBAD.       THIS INCLUDES THE EXPLOITATION OF \$33(a)(ii)         .       CAVE 4000CATIONS THAT         WERE DISCOVERED THROUGHOUT 21 JUL 10 WILL ALSO BE SEARCHED. THE INTENT OF THE CLEARANCE IS TO FURTHER DISRUPT POSSIBLE INS POSITIONS AND ACTIVITIES IN THE GUMBAD VALLEY. THIS         WILL ALSO SET THE CONDITIONS FOR \$33(a)(ii)       IVO GUMBAD OR TARAWA. LOCAL ATMOSPHERICS WILL DICTATE THE LOCATION AND TIMING FOR SHURAS.         18       EFFECT DESIRED       TF66B HAS EFFECTIVELY DISRUPTED INS SAFE-HAVENS IVO GUMBAD TO PROTECT	15		NIL
10       (TO INCLUDE WHEN/WHERE/TO WHOM THE HANDOVER OF THE CAPTURED PERSON OCCURRED)         17       FUTURE INTENTIONS         17       FUTURE INTENTIONS         FOLLOWING       \$33(a)(ii)         \$33(a)(ii)       \$33(a)(ii)         \$\$10       \$\$100000000000000000000000000000000000	1.6		
WHOM THE HANDOVER OF THE CAPTURED PERSON OCCURRED)17FUTURE INTENTIONSFOLLOWING \$33(a)(ii)17FUTURE INTENTIONSFOLLOWING \$33(a)(ii)18EFFECT DESIREDFOLLOWING \$33(a)(ii)18EFFECT DESIREDFOLLOWING \$133(a)(ii)	16		
CAPTURED PERSON OCCURRED)17FUTURE INTENTIONSFOLLOWING \$33(a)(ii)17FUTURE INTENTIONSFOLLOWING \$33(a)(ii)\$33(a)(ii)\$33(a)(ii)\$33(a)(ii)CLEARANCE OF AREAS OF INTEREST IVO GUMBAD. THIS INCLUDES THE EXPLOITATION OF \$33(a)(ii)CAVE \$400CATIONS THAT WERE DISCOVERED THROUGHOUT 21 JUL 10 WILL ALSO BE SEARCHED. THE INTENT OF THE CLEARANCE IS TO FURTHER DISRUPT POSSIBLE INS POSITIONS AND ACTIVITIES IN THE GUMBAD VALLEY. THIS WILL ALSO SET THE CONDITIONS FOR \$33(a)(ii)18EFFECT DESIREDTF66B HAS EFFECTIVELY DISRUPTED INS SAFE-HAVENS IVO GUMBAD TO PROTECT			
\$33(a)(ii)TF66B WILL CONTINUE THE CLEARANCE OF AREAS OF INTEREST IVO GUMBAD. THIS INCLUDES THE EXPLOITATION OF \$33(a)(ii). CAVE 300CATIONS THAT WERE DISCOVERED THROUGHOUT 21 JUL 10 WILL ALSO BE SEARCHED. THE INTENT OF THE CLEARANCE IS TO FURTHER DISRUPT POSSIBLE INS POSITIONS AND ACTIVITIES IN THE GUMBAD VALLEY. THIS WILL ALSO SET THE CONDITIONS FOR \$33(a)(iii). WILL ALSO SET THE CONDITIONS FOR S33(a)(iii). THE GUMBAD OR TARAWA. LOCAL ATMOSPHERICS WILL DICTATE THE LOCATION AND TIMING FOR SHURAS.18EFFECT DESIRED18EFFECT DESIRED			
CLEARANCE OF AREAS OF INTEREST IVO GUMBAD. THIS INCLUDES THE EXPLOITATION OF \$33(a)(ii). CAVE ①(0)CATIONS THAT WERE DISCOVERED THROUGHOUT 21 JUL 10 WILL ALSO BE SEARCHED. THE INTENT OF THE CLEARANCE IS TO FURTHER DISRUPT POSSIBLE INS POSITIONS AND ACTIVITIES IN THE GUMBAD VALLEY. THIS WILL ALSO SET THE CONDITIONS FOR \$33(a)(iii)WILL ALSO SET THE CONDITIONS FOR S33(a)(iii)I8EFFECT DESIREDTF66B HAS EFFECTIVELY DISRUPTED INS SAFE-HAVENS IVO GUMBAD TO PROTECT	17	FUTURE INTENTIONS	FOLLOWING s33(a)(ii)
GUMBAD.THISINCLUDESTHEEXPLOITATIONOF\$33(a)(ii)CAVE\$4,00CATIONSTHATWERE DISCOVEREDTHROUGHOUT21JUL10WILLALSOBESEARCHED.OFTHECLEARANCEISTOFURTHERDISRUPTPOSSIBLEINSPOSITIONSANDACTIVITIES IN THE GUMBAD VALLEY.THISWILLALSOSETTHECONDITIONSS33(a)(iii)IVOGUMBADORTARAWA.LOCALATMOSPHERICSWILLDICTATETHELOCATION AND TIMING FOR SHURAS.T66BHASEFFECTIVELY18EFFECT DESIREDTF66BHASEFFECTIVELYDISRUPTED			s33(a)(ii) TF66B WILL CONTINUE THE
EXPLOITATION OF \$33(a)(ii). CAVE ①@CATIONS THATWERE DISCOVERED THROUGHOUT 21 JUL10 WILL ALSO BE SEARCHED. THE INTENTOF THE CLEARANCE IS TO FURTHERDISRUPT POSSIBLE INS POSITIONS ANDACTIVITIES IN THE GUMBAD VALLEY. THISWILL ALSO SET THE CONDITIONS FOR\$33(a)(iii)IVOGUMBAD OR TARAWA. LOCALATMOSPHERICS WILL DICTATE THELOCATION AND TIMING FOR SHURAS.18EFFECT DESIREDTF66B HAS EFFECTIVELY DISRUPTED INSSAFE-HAVENS IVO GUMBAD TO PROTECT			CLEARANCE OF AREAS OF INTEREST IVO
CAVE MOCATIONS THAT WERE DISCOVERED THROUGHOUT 21 JUL 10 WILL ALSO BE SEARCHED. THE INTENT OF THE CLEARANCE IS TO FURTHER DISRUPT POSSIBLE INS POSITIONS AND ACTIVITIES IN THE GUMBAD VALLEY. THIS WILL ALSO SET THE CONDITIONS FOR \$33(a)(iii)WILL ALSO SET THE CONDITIONS FOR S33(a)(iii)IVO GUMBAD CATION AND TIMING FOR SHURAS.18EFFECT DESIRED18EFFECT DESIREDTF66B HAS EFFECTIVELY DISRUPTED INS SAFE-HAVENS IVO GUMBAD TO PROTECT			GUMBAD. THIS INCLUDES THE
WERE DISCOVERED THROUGHOUT 21 JUL 10 WILL ALSO BE SEARCHED. THE INTENT OF THE CLEARANCE IS TO FURTHER DISRUPT POSSIBLE INS POSITIONS AND ACTIVITIES IN THE GUMBAD VALLEY. THIS WILL ALSO SET THE CONDITIONS FOR S33(a)(iii)WILL ALSO SET THE CONDITIONS FOR S33(a)(iii)IVO GUMBAD OR TARAWA. LOCAL ATMOSPHERICS WILL DICTATE THE LOCATION AND TIMING FOR SHURAS.18EFFECT DESIREDTF66B HAS EFFECTIVELY DISRUPTED INS SAFE-HAVENS IVO GUMBAD TO PROTECT			EXPLOITATION OF s33(a)(ii)
10 WILL ALSO BE SEARCHED. THE INTENT OF THE CLEARANCE IS TO FURTHER DISRUPT POSSIBLE INS POSITIONS AND ACTIVITIES IN THE GUMBAD VALLEY. THIS WILL ALSO SET THE CONDITIONS FOR S33(a)(iii)10 WILL ALSO SET THE CONDITIONS FOR WILL ALSO SET THE CONDITIONS FOR S33(a)(iii)11 UC COUMBAD OR COUMBAD OR 			. CAVE <b>4)(0)</b> CATIONS THAT
OF THE CLEARANCE IS TO FURTHER DISRUPT POSSIBLE INS POSITIONS AND ACTIVITIES IN THE GUMBAD VALLEY. THIS WILL ALSO SET THE CONDITIONS FOR S33(a)(iii)S33(a)(iii)IVO GUMBAD OR TARAWA. LOCAL ATMOSPHERICS WILL DICTATE THE LOCATION AND TIMING FOR SHURAS.18EFFECT DESIREDTF66B HAS EFFECTIVELY DISRUPTED INS SAFE-HAVENS IVO GUMBAD TO PROTECT			WERE DISCOVERED THROUGHOUT 21 JUL
DISRUPT POSSIBLE INS POSITIONS AND ACTIVITIES IN THE GUMBAD VALLEY. THIS WILL ALSO SET THE CONDITIONS FOR S33(a)(iii)S33(a)(iii)IVO GUMBAD OR TARAWA. LOCAL ATMOSPHERICS WILL DICTATE THE LOCATION AND TIMING FOR SHURAS.18EFFECT DESIREDTF66B HAS EFFECTIVELY DISRUPTED INS SAFE-HAVENS IVO GUMBAD TO PROTECT			10 WILL ALSO BE SEARCHED. THE INTENT
ACTIVITIES IN THE GUMBAD VALLEY. THIS WILL ALSO SET THE CONDITIONS FOR S33(a)(iii)S33(a)(iii)GUMBAD OR TARAWA. LOCAL ATMOSPHERICS WILL DICTATE THE LOCATION AND TIMING FOR SHURAS.18EFFECT DESIREDTF66B HAS EFFECTIVELY DISRUPTED INS SAFE-HAVENS IVO GUMBAD TO PROTECT			OF THE CLEARANCE IS TO FURTHER
WILL ALSO SET THE CONDITIONS FOR \$33(a)(iii)S33(a)(iii)IVO GUMBAD OR TARAWA. LOCAL ATMOSPHERICS WILL DICTATE THE LOCATION AND TIMING FOR SHURAS.18EFFECT DESIREDTF66B HAS EFFECTIVELY DISRUPTED INS SAFE-HAVENS IVO GUMBAD TO PROTECT			DISRUPT POSSIBLE INS POSITIONS AND
s33(a)(iii)       IVO         GUMBAD       OR       TARAWA.       LOCAL         ATMOSPHERICS       WILL       DICTATE       THE         LOCATION AND TIMING FOR SHURAS.       INS       SAFE-HAVENS       IVO			ACTIVITIES IN THE GUMBAD VALLEY. THIS
GUMBAD       OR       TARAWA.       LOCAL         ATMOSPHERICS       WILL       DICTATE       THE         LOCATION AND TIMING FOR SHURAS.         18       EFFECT DESIRED       TF66B       HAS       EFFECTIVELY       DISRUPTED       INS         SAFE-HAVENS       IVO       GUMBAD       TO       PROTECT			WILL ALSO SET THE CONDITIONS FOR
GUMBAD       OR       TARAWA.       LOCAL         ATMOSPHERICS       WILL       DICTATE       THE         LOCATION AND TIMING FOR SHURAS.         18       EFFECT DESIRED       TF66B       HAS       EFFECTIVELY       DISRUPTED       INS         SAFE-HAVENS       IVO       GUMBAD       TO       PROTECT			s33(a)(iii) IVO
LOCATION AND TIMING FOR SHURAS.18EFFECT DESIREDTF66B HAS EFFECTIVELY DISRUPTED INS SAFE-HAVENS IVO GUMBAD TO PROTECT			
18EFFECT DESIREDTF66B HAS EFFECTIVELY DISRUPTED INS SAFE-HAVENS IVO GUMBAD TO PROTECT			ATMOSPHERICS WILL DICTATE THE
18EFFECT DESIREDTF66B HAS EFFECTIVELY DISRUPTED INS SAFE-HAVENS IVO GUMBAD TO PROTECT			LOCATION AND TIMING FOR SHURAS.
SAFE-HAVENS IVO GUMBAD TO PROTECT	18	EFFECT DESIRED	TF66B HAS EFFECTIVELY DISRUPTED INS
	_		
THE NORTHERN APPROACHES TO KC.			THE NORTHERN APPROACHES TO KC.
19 T/SSE NIL.	19	T/SSE	
20 DETAINED 1			
21 DOCEX/CELLEX/MEDEX NIL.	21	DOCEX/CELLEX/MEDEX	NIL.
22 EXPLOSIVES/WEAPONS NIL.	22		
23 REMARKS THERE WAS NO CIVCAS, COLLATERAL	23	REMARKS	THERE WAS NO CIVCAS, COLLATERAL
DAMAGE, ROE OR TARGETING ISSUES			DAMAGE, ROE OR TARGETING ISSUES
IDENTIFIED DURING THIS OPERATION AND			IDENTIFIED DURING THIS OPERATION AND
IT WAS CONDUCTED IAW THE DIRECTION			IT WAS CONDUCTED IAW THE DIRECTION
GIVEN IN THE COMISAF TACTICAL			GIVEN IN THE COMISAF TACTICAL
DIRECTIVE. THIS OPERATION IS ONGOING.			DIRECTIVE. THIS OPERATION IS ONGOING.

# **OP TEVARA SIN 12**

FROM: B66

## OPSUM OP TVSN 12 AS AT DTG: 23 0500DE JUL 10

### PRECEDENCE: IMMEDIATE

SER	SUBJECT	DETAIL
1	TYPE OF OPERATION	s33(a)(ii)
2	TARGET	s33(a)(ii)
3	DTG OF OPERATION	22 0500DE - 23 0500DE JUL 10
4	LOCATION OF OPERATION	s33(a)(ii) LOC MGRS 41S QR 7318 6461
	(GRID & DESCRIPTION)	s <sup>33</sup> (a MAIN MGRS 41S QR 728 651
		s33(a)(ii) MGRS 41S QR 7240 6401
		s33(a)(ii) MGRS 41S QR 718 625
		s33(a)(ii) MGRS 41S QR 715 626
		<sup>\$33(a)(ii)</sup> MGRS 41S QR 7123 6342
		MGRS 41S QR 7239 6243
5	SUMMARY OF OPERATION	AT 212230DE JUL 10 THE COY \$33(a)(ii)
		THEOLICHOUT THE DAY TEGE
		TE66-B <sup>\$33(a)(ii)</sup> CONDUCTED NUMEPOUS
		THROUGHOUT THE DAY, TF66-B AND TF66-B <sup>\$33(a)(ii)</sup> CONDUCTED NUMEROUS SEARC OF <sup>\$33(a)(ii)</sup> INCLUDING CAVE
		SYSTEM IVO MG S QR 727 639. AS THE
		CLEARANCES CONTINUED THROUGHOUT
		THE DAY \$33(a)(ii) THAT
		SIGNIFICANTLY MORE FIGHTERS AND
		AMMUNITION HAD BEEN SOURCED AND
		THAT ATTACKS LATER ON IN THE DAY
		WOULD BE MORE DISCIPLINED. TF66-B <sup>\$33(a)(ii)</sup>
		s <sup>33</sup> (a)(ii) AS A SHOW OF FORCE TO
		SUPPORT THEIR CLEARANCE OF \$33(a)(ii)
		IVO MGRS 41S QR 7125 6185.
		\$33(a)(ii)
		AT 1315DE TF66- DECLARED TIC AFTER
		BEING ENGAGED ROM NUMEROUS INS
		POSNS TO THEIR NORTH INCLUDING <sup>\$33(a)(ii)</sup>
		IVO MGRS 41S QR 73 65. THIS ENGAGEMENT SAW INS UTILISE
		NUMEROUS HVY WEAPONS POSNS TO THE
		N. N/W AND N/E. THIS ENGAGEMENT ALSO
		SAW <sup>\$33</sup> (a)(ii) ENGAGED BY SAF AND
		THEY BEGAN ENGAGING INS POSNS 150M
		THET DEGAN ENGAGING INS LOSINS 130IM

	1	e33(a)(ii)
		FROM THEIR LOCATION. \$33(a)(ii)
		BROUGHT ON STATION A
		ENGAGING IDENTIFIED INS FIRING POSNS
		s33(a)(ii) . THE TIC CLOSED
		AT 1555DE AND \$33(a)(ii)
		THAT THE INS HAD SUFFERED
		CASUALTIES AS A RESULT OF TF66-B <sup>\$33</sup>
		DIRECT FIRES.
		DIRECT TIRES.
		AT 1630DE TF66-B WERE \$33(a)(ii)
		AI IOSODE IFOO-D WERE
6	ISAF PERSONNEL	TF66, & s33(a)(iii)
	INVOLVED	- 22/-)/:::)
7	OTHER FRIENDLY FORCES	s33(a)(iii)
	INVOLVED	
8	FR MILITARY HARDWARE	s33(a)(iii)
9	FR CASUALTIES/EVACUEES	NIL
10	ENEMY FORCES INVOLVED	UNKNOWN
11	ENEMY MILITARY	SAF
	HARDWARE	
12	ENEMY	-s33(a)(ii)
12	CASUALTIES/EVACUEES/	CASUALTIES. THE s33(a s33(a)(ii)
	CAPTURED PERSONS	COULD NOT CONFIRM EKIA.
13	CIVILIANS INVOLVED	NIL
14	CIVPOL/PROVOST	NIL
14	INVOLVEMENT	NIL
15	MEDIA	NIL
15		NIL
16	INVOLVEMENT/INFORMED ACTION TO DATE	
16	(TO INCLUDE WHEN/WHERE/TO	NIL
	WHOM THE HANDOVER OF THE	
	CAPTURED PERSON OCCURRED)	
17	FUTURE INTENTIONS	TF66B AND \$33(a)(iii)WILL CONTINUE WITH
		DISRUPTION OPERATIONS THROUGH 23
		JUL 10 AND SET THE CONDITIONS FOR
		EXTRACTION POD 23/24 JUL 10. IT IS
		ASSESSED THAT INS ACTIVITIES MAY
		BECOME MORE EMBOLDENED
		THROUGHOUT 23 JUL 10 DUE TO THIS
		DATE BEING A HOLY DAY.
10	EFFECT DEGRED	
18	EFFECT DESIRED	PHYSICAL PRESSURE HAS BEEN
		MAINTAINED ON THE \$33(a)(ii)
		THROUGHOUT THIS PERIOD. KNOWN INS
		SAFE HAVENS AND BED DOWN LOCATION
		HAVE BEEN DISRUPTED IVO WESTERN
		SWK WHICH WILL HELP TF66 FURTHER
		UNDERSTAND THE INS LINKAGES AND
		INTENTIONS THROUGHOUT THE AO.
19	T/SSE	NIL.
20	DETAINED	NIL

21	DOCEX/CELLEX/MEDEX	NIL.
22	EXPLOSIVES/WEAPONS	NIL.
23	REMARKS	THERE WAS NO CIVCAS, COLLATERAL
		DAMAGE, ROE OR TARGETING ISSUES
		IDENTIFIED DURING THIS OPERATION AND
		IT WAS CONDUCTED IAW THE DIRECTION
		GIVEN IN THE COMISAF TACTICAL
		DIRECTIVE. THIS OPERATION IS ONGOING.

# **OP TEVARA SIN 12**

FROM: B66

### OPSUM OP TVSN 12 AS AT DTG: 24 0500DE JUL 10

### PRECEDENCE: IMMEDIATE

SER	SUBJECT	DETAIL
1	TYPE OF OPERATION	s33(a)(ii)
2	TARGET	s33(a)(ii)
3	DTG OF OPERATION	23 0500DE - 24 0500DE JUL 10
4	LOCATION OF OPERATION	s33(a)(ii) MGRS 41S QR 7318 6462
	(GRID & DESCRIPTION)	s33(a)(ii) MGRS 41S QR 7285 6517
		s33(a)(ii) MGRS 41S QR 7350 6551
		s33(a)(ii) MGRS 41S QR 7255 6430
		s <sup>33(a)(ii)</sup> MGRS 41S QR 74281 65374
5		MGRS 41S QR 73327         65756           22         2000DE         TF66-B         BEGAN
5	SUMMARY OF OPERATION	
		RELOCATING TO A NEW SAFEHOUSE IVO MGRS 41S QR 7255 6430. <sup>S3</sup> BEGAN
		RELOCACTING TO MARRY-UP WITH TF66-B
		s <sup>33</sup> (a)(ii) . DURING THE CONDUCT OF
		THIS ACTY, <sup>\$33(a)(ii)</sup>
		THAT INS WERE PREPARING ACTIVITIES
		AGAINST CF UTILISING STAND-OFF
		ATTACKS, GREEN BELT AMBUSHES AND
		IED ACTY ON LIKELY ROUTES BEING
		UTLISED BY CF.
		AT 23 0130DE TF66-B <sup>\$33(a)(ii)</sup> BEGAN A PATROL
		TO PROVE THE ROUTE TO <sup>\$33(a)(ii)</sup> .
		TF66-B <sup>s33(a)(ii)</sup> THEN SECURED <sup>s33(</sup>
		IVO MGRS 41S QR 733 (635. TF66-
		B <sup>\$33(a)(ii)</sup> MAINTAINED THAT POSN THROUGH
		OUT 23 JUL 10.
		AT 0800DE TF66-B <sup>\$33(a)(ii)</sup> COMMENCED A
		SHURA IVO MGRS 41S QR 725 643. THE LNS
		STATED THAT THE DETAINEE THAT WAS
		EXTRACTED BY TF66-B ON 21 JUL 10 IS
		NOT TALIBAN AND THEY REQUEST HIS
		RELEASE. LNS STATED THAT THEY WISH
		TO TRAVEL TO KANDAHAR ON 24 JUL 10
		AND HAVE REQUESTED THAT THEIR
		VEHICLES PROCEED WITHOUT BEING

SEARCHED s33(a)(ii)	s33(a)(iii) <sub>ELMS</sub>
ASSESS THAT THEY WILL	
TRANSPORT INJURED INS	
FOR TREATMENT. \$33(a)(ii)	
	TTENDEES. AT
THE CONCLUSION OF THE	
B <sup>\$33(a)(ii)</sup> ELMS COMMENCED A	N s33(a)(iii) LED
PATROL TO THE MOSQUE	
QR 7237 6452.	
s33(a)(ii)	THE INS
WERE MOVING A HVY WPN	
N TO S BY MOTORCYCLE.	
A MOTORCYCLE AT MGR 6736 BUT LOST VISUAL CON	-
0730 BUT LOST VISUAL CON	IACI.
TF66-B <sup>\$33(a)(ii)</sup> DEPLOYED A PAT	ROL N TO THE
MOSQUE IVO MGRS 41S QE	
s33(a)(ii)	INS ELMS
IN THE GREEN BELT WERE	PREPARING AN
AMBUSH AS THE ELEMENT	MOVED BACK
INTO THE SAFEHOUSE.	
AT 1115DE \$33(a)(ii) OB	
(3 X MAM) IVO MGRS 418	
s33(a)(ii) TRACKED TH OBERVED 1 X MAM CLIMB I	
OBERVED I A MANI CENND I	NIO A HOLE.
AT <b>1145DE</b> <sup>\$33(a)(ii)</sup> TRACKED TH	E SAME GROUP
OF MAMS TO A COMPOUND	
QR 7408 6558. ONE MAM W	VAS OBSERVED
TO HIDE OBJECTS WRAPH	
INTO A HAYSTACK AT THE	E REAR OF THE
COMPOUND.	
AT 1200DE THE 2 X MANG	ADDEADED TO
AT 1200DE THE 3 X MAMS MOVE IN ORDER TO <sup>\$33(</sup>	
	3 X MAMS CO-
ORDINATING OFFENSIVE AG	
TF66-B AND BEGAN MAN	
ENGAGE.	
e33/a)/ii)	
AT 1230DE TF66-	WAS ENGAGED
AND SUPPRESSED FRO	
WAS DECLARED . TF66- AFI RECEIVING EFFE VE	
. TF66- AFI	EHOUSE BEGAN
	s33(a)(ii)
NUMEROUS POSNS. AT 12 BECAME EFFECTIVELY EN	
TIC.	UAGE NITE
110.	

		AT 1250DE $s33(a)(iii)s33(a)(ii)$ TALKED $s33(s33(a)(iii)$ TALKED $s33(s33(a)(iii)$ TARGET BUT WAS UNABLE $s33(a)(ii)$ AT 1320DE $s33(a)(iii)$ CONTROL OF $s33(a)(iii)$ AND $s33(a)(ii)$ OVER A CONFIRMED INS FIRING POSN. $s33(a)(ii)$ AT 1335DE AT 1335DE $s33(a)(iii)$ REPLACED THE $s33(a)(iii)$ AT 1330DE TF66-B $s33(s33(a))$ INS RETURNING TO COMPOUNDS IVO MGRS 41S QR 742 657. THE TIC CLOSED AT 1425DE.
		AT 1655DE TF66-B <sup>\$33(a)(ii)</sup> BEGAN RECEIVING EFFECTIVE FIRE FROM THE E IVO MGRS 41S QR 7278 6472. . NSTR. TIC CLOSED AT 1727DE.
		AT 1855DE TF6 <sup>\$33(a)(ii</sup> AND <sup>\$33(a)(ii</sup> ) WERE ENAGAED BY MULTIPLE EN POSNS FROM THE SOUTH AND EAST IVO MGRS 41% QR 731 644. <sup>\$33(a)</sup> . 5 X MAMS WERE ENGAGED DURING THE TIC AND WERE SEEN MOVING COVERED UP WHEELBARROWS BETWEEN CACHE LOCATIONS USING WOMEN AND CHILDREN AS COVER. THE 5 X MAMS RAN INTO AN ORCHARD THROUGHOUT THE ENGAGEMENT. AS TF66-B CONTINUED THE CLEARANCE THROUGH THE ORCHARD, THEY DISCOVERED 1 X EKIA AND 1 X EWIA. THE EWIA WAS <sup>\$33(a)(ii)</sup> . HE HAD NO WEAPONS IN HIS POSSESSION AND <sup>\$33(a)(ii)</sup> THE CACHE LOCATIONS WERE EMPTY UPON EXPLOITATION. AS A RESULT, ONCE THE EWIA FINISHED HIS TREATMENT <sup>\$33(a)(ii)</sup> , HE WAS RELEASED.
		AT <b>0200DE</b> ALL TF66-B PERS ARRIVED BACK IN MNBTK. NSTR DURING EXTRACTION.
6	ISAF PERSONNEL INVOLVED	TF66, s33(a)(iii)
7	OTHER FRIENDLY FORCES INVOLVED	s33(a)(iii)
8	FR MILITARY HARDWARE	s33(a)(iii)
9	FR CASUALTIES/EVACUEES	NIL
-		

10	ENEMY FORCES INVOLVED	GROUPS OF 5-10 INS		
11	ENEMY MILITARY	NIL		
10	HARDWARE	s33(a)(ii)		
12	ENEMY			
	CASUALTIES/EVACUEES/	CASUALTIES. THE <sup>S33(a)(ii)</sup>		
	CAPTURED PERSONS	COULD NOT CONFIRM EKIA		
		EARLY ON IN THE DAY. 1 X EKIA WAS		
		CONFIRMED DURING THE TIC AT <b>1855DE</b> .		
13	CIVILIANS INVOLVED	NIL		
14	CIVPOL/PROVOST	NIL		
	INVOLVEMENT			
15	MEDIA	NIL		
	INVOLVEMENT/INFORMED			
16	ACTION TO DATE	NIL		
	(TO INCLUDE WHEN/WHERE/TO			
	WHOM THE HANDOVER OF THE CAPTURED PERSON OCCURRED)			
17	FUTURE INTENTIONS	POST OP ADMIN AND OPS DE-BRIEFS WILL		
1/		OCCURR.		
18	EFFECT DESIRED	PHYSICAL PRESSURE HAS BEEN		
10		MAINTAINED ON <sup>\$33(a)(ii)</sup>		
		THROUGHOUT THIS		
		PERIOD. KNOWN INS SAFE HAVENS AND		
		BED DOWN LOCATION HAVE BEEN		
		DISRUPTED IVO WESTERN SWK WHICH		
		WILL HELP TF66 FURTHER UNDERSTAND		
		THE INS LINKAGES AND INTENTIONS		
		THROUGHOUT THE AO.		
19	T/SSE	NIL.		
20	DETAINED	1		
20	DOCEX/CELLEX/MEDEX	NIL.		
22	EXPLOSIVES/WEAPONS	NIL.		
23	REMARKS	THERE WAS NO CIVCAS, COLLATERAL		
25		DAMAGE, ROE OR TARGETING ISSUES		
		IDENTIFIED DURING THIS OPERATION AND		
		IT WAS CONDUCTED IAW THE DIRECTION		
		GIVEN IN THE COMISAF TACTICAL		
		DIRECTIVE. THIS OPERATION IS ONGOING.		
L				

# OP TVSN-B-18

FROM: TF66B

## OPSUM OP TEVARA SIN-B-18 AS AT DTG – 14 2000DE OCT 10

# PRECEDENCE: IMMEDIATE

## ALL TIMINGS: LOCAL

SER	SUBJECT	DETAIL		
1	TYPE OF OPERATION	s33(a)(ii)		
2	TARGET	s33(a)(II)		
3	DTG OF INCIDENT	14 0200DE – 142000DE OCT 10		
4	LOCATION OF OPERATION (GRID & DESCRIPTION)	MNBTK – MGRS 41S QS 6968 1085 s33(a)(ii) – MGRS 41S QR 7210 6475 s33(a) – MGRS 41S QR 7524 6750 s33(a) – MGRS 41S QR 7674 6836 s33(a)(ii) – MGRS 41S QR 7108 5937 VEHICLE ROLLOVER – MGRS 42S TA 2598 8063		
5	SUMMARY OF OPERATION (ALL TIMINGS AFG LOCAL)	AT 0500DE ELEM OF TF66-B CONDUCTED \$33(a)(ii) TO \$33(a)(ii) \$33(a)(ii) IVO GONBAD MGRS 41S QR 729 646. \$33(a)(ii) COMPLETE AT 14 0530DE. AT 14 0430DE TF66-B CONDUCTED \$33(a)(ii) THE VILLAGE OF SHIN#(AY, W-SWK. AT 0550DE TF66-B COMMENCED \$33(a)(ii) FROM		
		WEST TO EAST. AT 0600DE <sup>\$33(a)(8)</sup> IDENTIFIED A MEDICAL CACHE IVO MGRS 41S QR 69826 58832, THE CACHE CONTAINED MED GAUZE, PENICILLIN AND IODINE. \$33(a) OWNER OF FIELD, HOWEVER, LN CLAIMS HE WAS NOT AWARE OF THE CACHE AS INS MOVE THROUGH THIS AREA FREQUENTLY AS A GROUP OF INS PASSED THROUGH 15 DAYS PRIOR.		
		AT 0713DE <sup>533(a)(ii)</sup> IDENTIFIED TWO GPS OF MAMS ATTEMPTING TO BYPASS BLOCK POSITIONS SOUTH FROM THE VILLAGE IVO MGRS 41S QR 7139 5883, NTERDICTED THE GROUP AND WHEN DIRECTED TO STOP THE TRAILING GP OF FIVE PAX COMPLIED AND \$33(a)(ii) THESE PAX WERE ALL LATER RELEASED. THE LEAD ELM OF 7-10 MAMS IGNORED <sup>533(a)(ii)</sup> DIRECTIONS TO STOP AND ATTEMPTED TO ESCAPE BY RED HILUX VEH <sup>533(a)(ii)</sup> DIRECTIONS TO STOP AND ATTEMPTED INTO 2-3 MANIELMS AND DISPERSED TO THE W, S AND E WITH WPNS. \$33(a)(ii) BUT WERE UNABLE TO INTERDICT THEM, LAST CONFIRMED GR IVO MGRS 41S QR 7117 5770. THROUGH \$33(a)(ii) IN RED HILUX <sup>533(a)(ii)</sup> LSO PID 1 X EWIA WITH GUNSHOT WOUND TO (a)HEST, F3RST AID WAS IMMEDIATELY SUPPLIED WITH (iii)NS DECLARED DECEASED AT 0825DE. NFTR. (ii)		
		AT 1135DE CLEARANCE OF SHINKAY WAS COMPLETE WITH NSTR. AT 1210DE, <sup>\$33(a)(ii)</sup> DETERMINED THAT A MAM LOCATED IN \$33(a)(ii) AND THE DECISION WAS MADE TO DETAIN AND EXTRACT THE MALE BACK TO MNBTK WITH 1		

Defence FOI 1027/24/25 Document 5

		TF66-Bs33(a)(ii)AT 1250DE, TF66-BWAS COMPLETE BTW MNBTK 14 1350DE.
		AT 14 0200DE TF66-E DEPARTED MNBTK SOUTH ON \$33(a) TO CONDUCT \$33(a)(ii) IVO(iDOAB. AT 04300DE \$33(a)(ii) S33(a)(ii) EXPERIENCED A ROLLOVER IVO MGRS 42S TA 2598 8063. \$33(a)(ii) CONTINUED WITH CLEARANCE IVO DOAB LEAVING \$33(a)(ii) CONTINUED WITH CLEARANCE IVO DOAB LEAVING \$33(a) TO PROVIDE SUPPORT TO THE INCIDENT. AT 0607DE A CAT-B CASUALTY SUSPECTED OF SPINAL INJURIES FROM THE ROLLOVER WAS \$33(a)(ii) . AT 0700DE THE \$33(a)(ii) VEH WAS DECLARED \$33(a)(ii) RETURNED TO MNBTK 1000DE.
		REFORMED TO WINDER TOODE.
		AT 0930DE s33(a)(ii) IVO MGRS 41S QR 76974 68623 s33(a)(ii) REMAINDER OF FE CONDUCTED CLEARANCE OF DOAB.
		AT 1230DE CLEARANCE OF DOAB WAS COMPLETE, NSTR. IT WAS NOTED DUE TO THE TERRAIN TF66-B <sup>\$33(a)(ii)</sup> COULD NOT \$33(a)(ii) WAS RESTRICTED BY AQUA DUCTS. a)
		(ii) THROUGHOUT THE AFTERNOON \$33(a)(ii) WERE RECEIVING SPORADIC FIRE FROM MULTIPLE EN POS IVO GUMBAD. TF66-B \$33(a)(ii)
		REQUESTED \$33(a)(ii) ON EN POS LOCATED AS FOLLOWS: \$33(a)(ii) AT 1400DE, \$33(a)(ii)
		MGRS 41S QR 72144 67762. s33(a)(ii) AT 1405DE, s33(a)(ii)
		Social         TIC IVO MGRS 41S QR 744 672.           s33(a)(ii)         AT 1417DE, s33(a)(ii)           Social         AT 1417DE, s33(a)(ii)           Social         AT 1446DE, s33(a)(ii)
		AREA NEUTRALISED. ICOM RECEIVED SUGGESTED THAT
		ICOM C/S s33(a)(iii) HAD BEEN KILLED (UNCONFIRMED); s33(a)(ii) NFTR.
		AT 1516DE TF66-B <sup>\$33(a)(ii)</sup> DEPARTED \$33(a)(ii) TO MNBTK.
		a) AT 1538DE DURINIG \$33(a)(ii) ID A POSS IED DETONATION 50M TO THEIR LEFT IVO MGRS 41S QR 779 688, NFTR.
		AT 1930DE TF66-s33(a)(ii) AT MNBTK.
		CAT-B CASUALTY REPORTED STABLE AND WILL BE ON FULL DUTIES ON RETURN TO MNBTK IN FOLLOWING DAYS.
6	ISAF PERSONNEL INVOLVED	TF66-B, s33(a) , s33(a)(iii)
7	OTHER FRIENDLY FORCES INVOLVED	NIL
8	FR MILITARY HARDWARE FR CASUALTIES/EVACUEES	NIL
9	TIN CASUALTIES/EVACUEES	

Defence FOI 1027/24/25 Document 5

10	ENEMY FORCES INVOLVED	NIL
11	ENEMY MILITARY HARDWARE	NIL
12	CIVILIANS INVOLVED	NIL
13	CIVPOL/PROVOST	NIL
	INVOLVEMENT	
14	MEDIA	NIL
	INVOLVEMENT/INFORMED	
15	ACTION TO DATE	NIL
	WHEN/WHERE/TO WHOM THE HANDOVER OF THE	
	CAPTURED PERSON	
	OCCURRED)	
16		CONTINUE FUOPS PLANNING FOR OP TEVARA SIN 18.
17	EFFECT DESIRED	THE CONTINUED PRESSURE ON THE \$33(a)(ii) WILL
		ASSIST IN SETTING THE CONDITIONS FOR THE
		ESTABLISHMENT OF A SOTF(S) VSO SITE IVO SHAH WALI
		KOT. THIS WILL ASSIST IN ENABLING GOVERNANCE AND
		SECURITY IN AN AREA IMPORTANT TO THE STABILITY OF
		NORTHERN KANDAHAR.
18	ASSESSMENT - INS / THREAT	FROM REPORTING FROM TF66 – B CALLSIGNS AND s33(a)(iii)
	GPS	IT IS ASSESSED THAT THE INS MAINTAIN THE ABILITY TO
	ABILITY OF INS TO	CONDUCT FUTURE ACTIONS. IN PARTICULAR THE INS IN THE
	CONDUCT FUTURE	SHAH – E – MARDAN REGION s33(a)(ii)
	OPS	
	INS MORALE	
	COORDINATION OF INS	ESPECIALLY TOWARDS ARGHANDAB AND KHAKREZ. THIS INS
	GROUPINGS	GROUP WILL CONTINUE TO TARGET THE PRO-GIROA
		VILLAGE OF CHENAR AND HARASS LN AND s33(a)(ii)
		IVO OF BAGHTU / WECH
		BAGHTU VALLEY. IN THE SHORT TERM HOWEVER, THIS WILL
		DEPEND ON AMMUNITION SUPPLY \$33(a)(ii) THE INS WERE URGENTLY
		SEEKING. THE INS COORDINATION WAS ONCE AGAIN VERY
		GOOD WITH CLEAR GUIDANCE ESPECIALLY IVO GONBAD
		OBSERVED ON PTT. THE SAME COMMANDERS OBSERVED ON
		PREVIOUS ACTIONS IN THIS AREA WERE AGAIN THE KEY
		INDIVIDUALS ORGANISING INS ACTION. FROM <sup>\$33(a)(iii)</sup>
		REPORTING IT WAS ONCE AGAIN SUGGESTED THAT THE
		GONBAD AREA HAS SOME TYPE OF TRAINING AREA WITHIN
		ITS ENVIRONS. IT IS ALREADY THOUGHT THAT PARTICULAR
		MULLAHS WITHIN THIS REGION HAVE ESTABLISHED UP TO 3
		POSSIBLE MADRASSA'S AND A NUMBER OF ARABIC KORANS
		WERE FOUND DURING THE GONBAD CLEARANCE.
		ADDITIONALLY THERE WAS REPORTS OF INS FROM
		WAZIRISTAN AND ZABUL IN THE AREA ACCORDING TO \$33(a)(iii)
		REPORTING. THE INS TTP OF UTLISING KIDS TO TRANSPORT
		LOGISTICAL SUPPORT FOR THE FIGHTERS WAS THOUGHT
		TO BE OCCURING ONCE AGAIN IN GONBAD. IT IS THOUGHT
		THAT LARGE NUMBERS OF MAMS FROM BOTH SHINKAY AND
		DOAB WERE INVOLVED IN THE ATTACKS AGAINST THE ANSF
		AND S33(a)(iii) VO OF GONBAD DUE TO THE DISTINCT LACK OF
		PRESENCE IN BOTH VILLAGES AND THE PROXIMITY TO
10		REPORTED INS STAGING AREAS.
19	ASSESSMENT – LOCAL	AS STATED ABOVE BOTH DOAB AND SHINKAY HAD A
	ATMOSPHERICS     ATTITUDE OF LNS TO	DISTINCT LACK OF MAMS IN THE VILLAGE. AS A RESULT THERE WAS LITTLE INTERACTION WITH THE LN.
	ATTTODE OF LINS TO     ANSF / GIROA	
	ANSE / GIROA     ATTITUDE OF LNS TO	
	• ATTITUDE OF LNS TO CF ATTITUDE OF LNS	
	TO INS	
	10103	

	PARTICIPATION IN CF /	
	GIROA INITIATIVES /	
	NUMBER OF INS     INFORMALLY	
	REINTEGRATING	
	REPORTS OF OUT OF	
	AREA FIGHTERS	
	<ul> <li>EMPLOYMENT OF</li> </ul>	
	MAMS	
20	T/SSE	NIL
21	ENEMY CASUALTIES /	1 X EKIA – TF66-BS33 CONFIRMED,
	CASUALTY WAS INS COURIER)	ELEMENTS FROM TF66-B <sup>\$33(a)(ii)</sup> ORTAR ENGAGEMENT
22	ENEMY DETAINED /	1 X DETAINEE (SHINKAY)
	EVACUEES (NOTE IF INS	
	COURIER)	
23	JACKPOTS	NIL
24	DOCEX/CELLEX/MEDEX	NIL
25	EXPLOSIVES/ WEAPONS /	MEDICAL CACHE CONSISTING OF MED GAUZE, PENICILLIN
	DRUGS / CASH / CACHE	AND IODINE
26	IED (EMPLACEMENT, STRIKE,	NIL
07	FIND, FACILITY, LN TURN IN)	A 10
27	BIOMETRIC ENROLMENTS	NIL
28	BATTLE SPACE HANDOVER	NIL
	DETAILS	NIII
29	REMARKS	NIL



# HEADQUARTERS TASK GROUP 633.11 Australian Special Operations Task Group Task Force 66



### See distribution

# TF66-B OP TEVARA SIN XIX OPERATIONAL SUMMARY: 28 OCT - 07 NOV 10

### References:

A.	s33(a)(iii)	
B. C. D. E.	s33(a)(iii) s33(a)(iii) s33(a)(iii) s33(a)(iii)	
F. G. H.	s33(a)(iii) s33(a)(iii) s33(a)(iii)	
I. J. K.	s33(a)(iii) s33(a)(iii) s33(a)(ii)	

Time Zone: Time zone used throughout this operational summary is DE (AFG local).

Date of Operation: 28 October - 07 November 10.

# Introduction

1. The aim of this document is to provide a summary of operations and operational effects achieved during the conduct of OPERATION TEVARA SIN XIX (OP TVSN XIX).

## **Task Organisation**

2. The composition for TF66-B elements during OP TVSN XIX is detailed in figure 1.



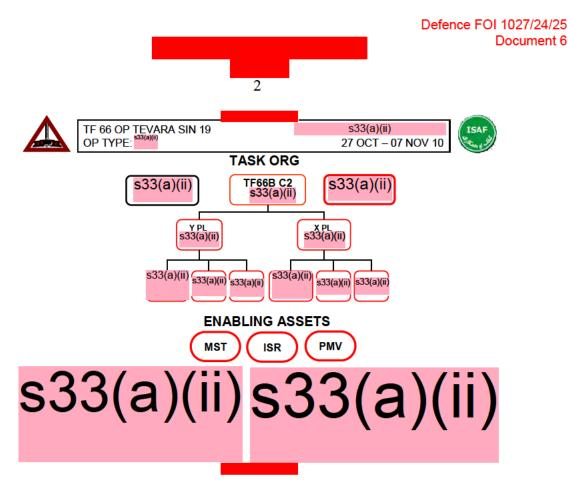


Figure 1. Composition of TF66-B for OP TVSN XIX.

# **CONOP** Summary

3. The approved CONOPS summary for OP TVSN XIX is shown below in figure 2.

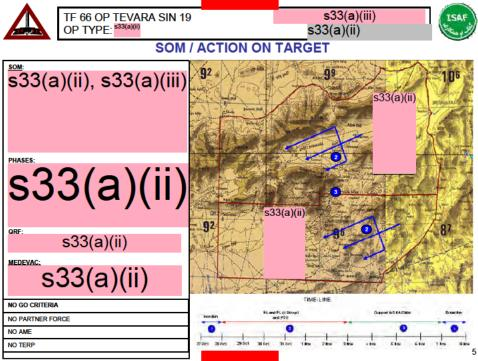


Figure 2. CONOP summary





### Situation

This TG has been actively planning \$33(a)(ii) 4. in West SWK in order to maintain West SWK as an INS sanctuary and control the LN population. The INS also intend to continue to target the Pro - GIRoA village of Chenar which provides a large amount of MAM manning the s33(a)(ii) . As a result of INS activity, <sup>\$33(a)(ii)</sup> . In Jul TF66 -B operations IVO Gumbad saw numerous INS swarm with at least 4 INS commanders controlling INS action identified by s33(a)(ii) During Aug TF66-B with s33(a)(iii) cleared Kundelan, with at least two INS commanders co-ordinating efforts identified with sa(a)(a) and in Oct the clearance of Zangitan s33(a)(ii) INS activity IVO of Gumbaz. Coincidently from recent TF66 operations conducted in the Khakrez district it was confirmed that INS from the s33(a)(ii) operate in both Khakrez and SWK districts and are actively planning operations to be conducted as far South as Arghandab. Additionally INS IVO Gumbad and Kundelan have been planning to s33(a)(ii) a reported ZPU

variant and dushka. The INS are reportedly planning to conduct a SAFIRE activity IVO the Shah–e–Mardan Ghar mountain range.

## **Mission Statement**

5. TF66 is to disrupt the **s33(a)(ii)** IVO W SWK from 27 Oct – 7 Nov 10 IOT protect the GLOC and northern approaches to KC.

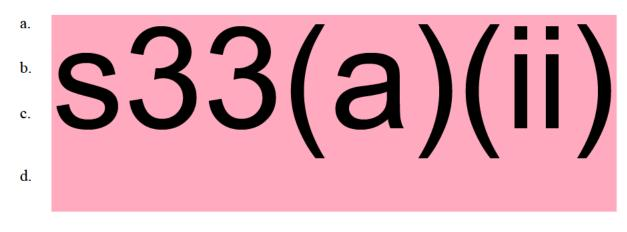
## **Commander's Intent**

## Purpose

6. To protect the GLOC and northern approaches to KC

# Method

7. This operation supports COMD RC(S) SOM by disrupting INS safe-havens impacting on the security of the GLOC and KC. The INS CoG is their ability to maintain FOM throughout the local population. TF66 B will undermine the INS CoG through the following DEs:





### End state

Blue: CF FoA/FoM is enhanced due to the disruption of INS leadership and IED 8. facilitators. The battle space is shaped for future ISAF operations (HAMKARI), of note establishment of a SOTF South \$33( site IVO Shah Wali Kot. FE B is re-postured at MNBTK ready for future tasking.

9. Green: ANSF capability is enhanced and the ANSFs capability to provide security is demonstrated in the eyes of LN.

Red: INS safe havens have been disrupted and INS network, caches, staging areas and 10. C2 within SWK degraded. Complex attacks on LN/ANSF/CF are reduced \$33(a)(ii)

White: INS malign influence reduced and LN FoM enhanced. GIRoA strategic 11. messaging accepted and support for and confidence in GIRoA/CF enhanced. INS C2 on the northern approaches to KC disrupted. The INS threat to the local population, GIROA and CF has been degraded through Intelligence led targeting of C2 nodes, IED facilitation networks, caches, safe havens and re-supply points.

### **Detailed Conduct of Operations**

At 28 0800DE TF66-B<sup>\$33</sup> departed MNBTK and <sup>\$33(a)(ii)</sup> 12. TF66-s33(a)(ii) at 1000DE moving South West through Kekhay.

At 1000DE TF66-B<sup>\$33</sup> departed MNBTK and <sup>\$33(a)(ii)</sup> 13 TF66-s33(a)(ii) IVO Tanachuy and commenced moving South West.

IVO CHENAR indicated to TF66-B<sup>\$33</sup> and <sup>\$33(a)(ii)</sup> At approx **1115DE** <sup>\$33(a)(ii)</sup> 14. that INS had recently moved into the area and were currently located IVO Parian. It was also reported that this INS group had been responsible for small arms attacks on \$33(a)(ii) in the last 48-72 hrs. s33(a)(ii) indicated that they wished to clear the reported location of the Insurgents with assistance from TF66-E<sup>s33(a)(ii)</sup> s33(a)(ii)

At 1234DE TF66-B<sup>\$33</sup> veh mounted elms struck an IED at MGRS 42S TA 2008 7866. 15. There was 1 x CAT C casualty with a minor ankle injury. The IED was believed to be no/low metal content. The vehicle struck was \$33(a)(ii) . The veh was reported as recoverable. The intent was s33(a)(ii)

a recovery team from MNBTK. The injured member returned to MNBTK with the vehicle.

16. At **1240DE** elem from TF66-B<sup>\$33</sup> conducted <sup>\$33(a)(ii)</sup>

clearance of the green belt IVO MGRS 41S OR 794 691 and struck an IED. The IED strike was IVO MGRS 41 SOR 797 695. 1 x CAT C casualty (lower back injury) was sustained. s33(a)(ii) at 28 1320DE Oct 10. The vehicle was assessed as \$33(a)(ii)

. TF66-B(s33s33(a)(ii) continued clearance of the green belt. sss(a)(II) (a)

17. At **1440DE** during the conduct of the clearance,  $^{s33(a)(ii)}$  located 2 x 50 Kg of Ammonium Nitrate bags and one diesel drum at MGRS 41S QR 78862 68765. The contents of this cache  $^{s33(a)(ii)}$  at 1543DE.

18. At 1523DE the AME of the CAT C casualty was conducted with s33(a)(ii) for further diagnostics. The IED struck vehicle was s33(a)(ii) . At 1533DE a second suspected IED was located and s33(a)(ii)

 19. TF66-s33(a)(ii)
 PMV. This vehicle was then moved

 to at 29 0800DE Oct 10 to
 s33(a)(ii)
 recovery team from

 MNBTK.
 PMV. This vehicle was then moved

20. during the conduct of the <sup>\$33(a)(ii)</sup> of interest as follows:

identified two persons

- a. Name <sup>\$33(a)(ii)</sup>
- b. Fathers Name <sup>s33(a)(ii)</sup>
- c. Tribe s33(a)(ii);
- d. Occupation  $-\frac{s33(a)}{(ii)}$ ; and
- e. Compound Loc MGRS 41 S QR 78870 68775.
- a. Name <sup>\$33(a)(ii)</sup>; and
- b. Fathers Name <sup>s33(a)(ii)</sup>

21.  $s_{33(a)(ii)}$  identified these individuals and stated that they were involved in IED ACTY. There is believed to be  $s_{33(a)(ii)}$  stated that he was responsible for an IED killing 4 x LN in recent reporting.

22. s33(a)(ii)

23. At 1630DE the s33(a)(ii) with all C/S back in the s33(a)(ii) at 1705DE.

24. At **172ODE** another suspected IED was located IVO the TF66-B(<sup>\$33(a)(ii)</sup> A<sup>\$33(a)(ii)</sup> was affected at **1730DE**. At **1735DE** TF66-B(<sup>\$33(a)(ii)</sup> at MGRS 41S QR 8029 6824. <sup>\$33(a)(ii)</sup> conducted without

incident.

25. At 1845DE CAS arrived on a	station to s33(a)(ii)	of the IED struck veh approved by
commander JTF633 and RC(S).	s33(a	ı)(ii), s33(a)(iii)

There was no CIVCAS and

NO damage to local infrastructure from either engagement. s33(a)(iii) checked off station at 1909DE.

26. At 29 0600DE Oct 10 a TF66 \$33(a)(ii)

IVO MGRS 42S TA 2598

7973, arriving at 0705DE. At 0750DE a TF66 s33(a)(ii)

The TF66 recovery<sup>\$33(a)(ii)</sup>

at **0845DE** and returned to MNBTK, arriving BTW at **0955DE**.

27. At **29 0740DE Oct 10** TF66-B<sup>**s**33</sup> departed the <sup>**s**33(**a**</sup> RON loc and moved South West towards Kundelan. At **0840DE** a PM<sup>**v**</sup> became U/S due to <sup>**s**33(**a**)(ii)</sup> . The issue continued to Kundelan at **0915DE**.

28. At 0946DE TF66-B C/S were advised that \$33(a)(ii)

to re-commence with their

respective SOM.

29. At **1300DE** TF66-B<sup>**s**33</sup> departed the  $s_{1}^{s_{1}}$  loc and re-commenced their movement to Kundelan. At **1341DE** a large explosion was heard to the south of Kundelan.  $s_{1}^{s_{1}}$  indicated that the explosion was an IED set-off by a goat.

30. At **1445DE** INS engaged TF66- $s^{33(a)(ii)}$  with sporadic SAF. This engagement was short in nature. An accurate point of origin was not able to be located.

31. At **1500DE** the TF66-<sup>s33(a)(ii)</sup> at **MGRS 41S QR 7720 6354** whilst an elem continued with a route clearance South West.

32. At **1513DE** TF66-B(<sup>\$33(a)(ii)</sup> located an IED and <sup>\$33(a)(ii)</sup> at **1539DE**.

33. TF66-B( $^{s33(a)(ii)}$  of the Kundelan green belt. A large amount of MAM movement was observed within Kundelan during the day, NSTR  $^{s33(a)(ii)}$ .

34. At **1545DE** TF66-B(<sup>\$33(a)(ii)</sup> IED strike on 28 Oct 10.

35. TF66-B(<sup>\$33(a)(ii)</sup> commenced a clearance along the route expected to be used for infiltration towards Naveh on 30 Oct 10. During the clearance <sup>\$33(a)(ii)</sup> located 2 x IED and <sup>\$33(a)(ii)</sup>

36. At **1614DE** <sup>\$33(a)(ii)</sup> with TF66-B engaged a PID INS co-coordinating offensive action. The INS immediately took cover and w not observed again.

37. At **30 0430DE** <sup>\$33(a)(ii)</sup> from TF66-B(<sup>\$33(a)(ii)</sup>) posns IVO MGRS 41S QR 755 635.

38. At **0630DE** TF66-B(s33(a)(ii) and moved into the Kundelan green belt. LNs reported that the individual who engaged TF66-B( $s_{33}^{s}$ ) on **29 1806 Oct 10** has a mental disability and was not an INS. LNs offered to bring the individual to meet with TF66-B(s33(a)(ii)



damaged in the IED strike

39. At 0730DE C/S \$33(a)PID INS spotters co-ordinating offensive action against TF66-B.At 0754DE TF66-B(\$)) engaged the PID INS spotters. The INS spotters were engaged IVOMGRS 41S QR 76025 62515. A\$33(a)(ii)and confirmed 2 x EKIA.

40. At **0750DE** TF66-B(<sup>s33(a)(ii)</sup> on 28 Oct 10.

41.

At **0800DE** TF66-B(<sup>\$33(a)(ii)</sup> and moved West towards Naveh.

42. At **0849DE** TF66-B( $\stackrel{s}{3}$ ) reported an IED find IVO MGRS 42S TA 1927 7856 and s33(a)(ii)

43. At 0915DE TF66-B(<sup>\$33</sup>(a)(ii) moved to compound <sup>\$33</sup>(a)(ii) and <sup>\$33</sup>(a)(ii) to \$33(a)(ii) after observing an increase in MAM movement, NSTR.

44. At **0857DE** TF66-B( ${}^{S3}_{34}$  reported a possible IED at **MGRS 76156 63138**. The IED was described as tape suspended in a tree (a possible command pull) leading to fresh mud in the wall where the main charge was possibly located. The IED was  ${}^{S3(a)(ii)}$ 

45. At **0935DE**  $s^{33(a)(ii)}$  and TF66-B attended a Shura IVO MGRS **41S QR 7642 6292** with 40 x MAM attending and  $4^{s33(a)(ii)}$ . At **0950DE** the Shura was complete with a  $s^{33(a)(ii)}$ .

46. At **1000DE** TF66-B<sup>\$33(a)(ii)</sup> nd <sup>\$33(a)(ii)</sup> elems moved IVO MGRS 768 630 to conduct a second Shura with village elders. During the conduct of this Shura C/S TF66-B moved to clear and exploit a cave system IVO MGRS 41S QR 76154 63369 then mov East and clearing compounds <sup>\$33(a)(ii)</sup> and <sup>\$33(a)(ii)</sup> NSTR.

47. During the conduct of both Shura's <sup>\$33(a)(ii)</sup> PID INS spotters co-coordinating offensive action IVO MGRS 41S QR 7690 6293. The individual was using children as a shield and was unable to be engaged.

48. At **1015DE** TF66-B found s<sup>33(a)(ii)</sup> an IED.

49. At **1110DE** TF66-B<sup>S33(a)(ii)</sup> ound <sup>S33(a)(ii)</sup> an IED.

50. At **1140DE** the Shura was completed with TF66-B(<sup>\$33(a)(ii)</sup> by **1230DE**.

51. At **1218DE** TF66-B found <sup>\$33(a)(ii)</sup> an IED.

 52. At 1445DE TF66-B(\$3 established
 \$33(a)(ii)
 MGRS 41S QR 77210

 75400, to await
 \$33(a)(ii)
 .

53. At **1500DE** the <sup>\$33(a)(ii)</sup> for TF66-B with <sup>\$33(a)(ii)</sup> and 2 x detainees were back loaded to MNBTK. TF66-B remained <sup>\$33(a)(ii)</sup> and commenced their task at F/L.



# s33(a)(ii)

55. At **0800DE** TF66-B( $s^{33(a)(ii)}$  departed the  $s^{33(a)(ii)}$  and moved into the Kundelan green belt to conduct a  $s^{33(a)}$  with the local populace. The  $s^{33(a)(ii)}$  knew members of the community and led the Shura. The locals repeated the same themes to come out of previous Shura's; that additional  $s^{33(a)(ii)}$  are required. They requested a check point from  $s^{33(a)(ii)}$  to Kundelan in order to support their rejection of the Taliban. Throughout the  $s^{33(a)}$  LNs continued to state that Gumbad is an operating base for Taliban.

56. TF66-B( $^{s_3}$  continued with their movements towards the village of Naveh at first light. At **0840DE** an IED functioned IVO TF66-B( $^{s_3}$  MGRS 41S QR 752 732, after being activated by a camel. A Kuchi mbr responded to the incident and stepped on a second IED killing him instantly.  $^{s_{33}(a)(ii)}$  members responded to the incident, NSTR. INS ICOM stated LNs are to stay indoors due to the IED threat and stated that LNs were responsible for their own lives.

57. TF66-B( $^{s3}_{3}$  conducted a  $^{s33(a)(ii)}$  in Kundelan from 1430DE. LNs reported similar issues to those previously reported and re-enforced their concerns for INS retribution once TF66-B depart.  $^{s33(a)(ii)}$  members questioned three suspicious MAMs after over hearing them listening to an INS channel. Questioning revealed that the MAMs were listening on SW radio for their situational awareness.

58. TF66-B( $^{s33(a)(ii)}$  IVO  $^{s33(a)(ii)}$ . At 1330DE, the ptl found between 150-200kg of ammonium nitrate and possible mixing apparatus in compound  $^{s33(a)(ii)}$  Upon further inspection  $^{s33(a)(ii)}$ , the ammonium nitrate was assessed to be of an illegal nature.

59. At 01 0800DE Nov 10 TF66-B(\$33(a)(ii)commenced a deliberate clearancetowards Zangitan. This clearance ceased at 1000DE due to the high IED threat in the immediatevicinity.\$33(a)(ii)was then moved South\$33(a)(ii)commence a deliberate clearance South towards Zangitan.

60. At **0800DE** a TF66-B( $^{s33(a)(ii)}$  South IVO Naveh. At **0850DE** an IED detonated approximately 3m from the dismounted C/S at **MGRS 41S QR** 7426 7107 with nil injuries occurring from the blast. Reporting indicated that it was  $^{s33(a)(ii)}$ . TF66-B( $^{s3}_{3(}$  continued South and secured a  $^{s33(a)}_{Vii}$  IVO MGRS 41S QR 740705.

61. At 1145DE TF66-Bcommenced team level disruption patrol with elms establishings33(a)(ii)IVO MGRS 41S QR 759 640s33(a)(ii)on villages West of Kundelan.

62. At **1300DE** TF66-B<sup>853</sup>

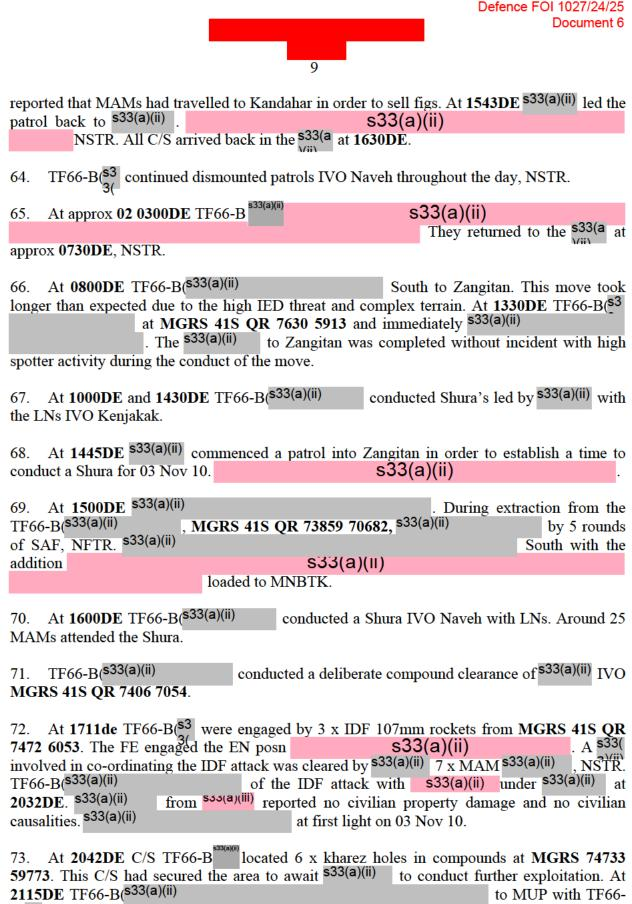
s33(a)(ii)

# NSTR.

63. At **1300DE** <sup>\$33(a)(ii)</sup> led a dismounted patrol into Western Kundelan. Elms <sup>\$33(a)(ii)</sup> for the patrol IVO MGRS 41S QR 7585 6277. <sup>\$33(a)(ii)</sup> conducted a clearance of several compounds in the vicinity, NSTR. <sup>\$33(a)(ii)</sup> noted a lack of MAMs in the area. LNs



54.



B<sup>ssaam</sup> to conduct further exploitation through the POD 02/03 Nov 10 on the kharez system.

 $74_{(ii)}^{a)}$  Through further exploitation of the area, it was confirmed this system was a man made cave system not a kharez as previously thought.  $s_{33(a)(ii)}$  exploited the cave system and

/ii\

10

estimated it to be approx 100m in length. The 2 x weapons wrapped in blankets found were a .303 rifle with ammunition and a WWII style machine gun, NFTR.

75. At **03 0050DE** all TF66-B C/S were complete back in s33(a)(ii) . Entrance to the cave system was s33(a)(ii) ) NFTR.

76. At **0522DE** the TF66-B(<sup>\$33(a)(ii)</sup> conducted <sup>\$33(a)(ii)</sup> led first light clearances of COI IVO **MGRS 41S QR 7421 6888** and **41S QR 7404 6886**, NSTR.

77. At 0522DE TF66-B(<sup>\$33(a)(ii)</sup> conducted <sup>\$33(a)(ii)</sup> first light led clearances o <sup>\$33(a)(ii)</sup> IVO MGRS 41S QR 7318 7429, NSTR.

78. At 0612DE a young LN male approached TF66-B(\$33(a)(ii)\$33(a)(ii). He wasvisibly shaken as the Taliban were trying to kill him. Subsequently TF66-B\$33(a)(ii). He wasparticular individual protection.a)

79. At **0815DE** TF66-B(**s**<sup>33</sup>(**a**)(**ii**) was conducted on **s**<sup>33</sup>(**a**)(**ii**) clearances the patrol rtnd to the designated strong point. IVO Safi there are significant underground watercourses supplying the village with an abundance of good quality water for both consumption and irrigation. Note - this is in stark contrast to Kenjakak. Safi is populated by the Barakzai tribe. There are mosque's located at **s**<sup>33</sup>(**a**)(**ii**) and **s**<sup>33</sup>(**a**)(**ii**)

80. At **0900DE** TF66-B( $s^{33(a)(ii)}$  conducted a Shura in Zangitan. During the Shura, LNs described a poss cache location that was IVO  $s^{33(a)(ii)}$  positions at that time. LNs stated a group of 6-10 INS on motorcycles had been in the Zangitan area 5-6 days ago but had not been seen since. LNs also reported that they believed that IEDS had been emplaced on the road to the N/W of Zangitan close to the TF66-B( $s^{33(a)(ii)}$ .

81. At **0940DE** TF66-B( $^{s33(a)(ii)}$  searched  $^{s33(a)(ii)}$  with NSTR.

82. At **1100DE** an INS was PID moving into Zangitan on a motorcycle to re-fuel. TF66-B vectored onto the MAM riding the motorcycle. TF66-B approached the last seen location the MAM and motorcycle IVO compound at **MGRS 41S QR 73915 57125**. Upon searching the compound, TF66-B located a motorcycle with a warm engine, hidden under blankets in a back room. The MAM previously observed was also located Inside the compound. The POIs motorcycle had been recomfigured with est INS TTP of disconnected headlights and charger for phone. The POI tested positive for Picric Acid and nitrates. The POI was found to have an ICOM receiver currently on an INS frequency. The POI also had a device (electric bike horn) that was assessed to be most likely used as a continuity tester for IED emplacing / construction. The ICOM receiver and motorcycle **\$33(a)(ii)**. The POI is currently held by TF66-B **\$33(a)(ii)** and will be further screened. **\$33(a)(ii)** 

83. At **1115DE** TF66-B(<sup>\$33(a)(ii)</sup> discovered a cache IVO the area described by LNs during a Shura. The cache consisted of an un-opened liner of 7.62mm rnds hidden under a pile of rocks. <sup>\$33(a)(ii)</sup> continued with a search of the area with NFTR. The cache was replaced \$33(a)(ii)





s33(a)(ii)

the following day.

84. Throughout the afternoon TF66-B(<sup>\$33</sup>(a)(ii) led patrol to exploit caves located in the S/W region of Zangitan, NSTR. All TF66-B

85. At **1335DE** a Shura was conducted as the LNs did not show for the Shura planned at **1000DE**. The Shura was held IVO Naveh.

86. At **1535DE** elem of TF66-B(<sup>\$33(a)(ii)</sup> declared TIC. Patrols on the Eastern bank of the Mandra were engaged by two groups of INS by SAF.

87. At 1625DE <sup>\$33(a)(ii)</sup> INS move via 4 x motorcycles to an RV at MGRS 41S
QR 73007 65217. INS were then observed to move to a second RV IVO of a mosque, MGRS
41S QR 72370 64517. Weapons were then seen to be cached in compounds <sup>\$33(a)(ii)</sup>
IVO MGRS 41S QR 72431 64429. At 1653DE the TIC was declared closed.

88. At **1630DE** elms of TF66-B(<sup>\$33(a)(ii)</sup> a dismounted patrol to search local wells, possible kharez systems and abandoned compounds. During the patrol an IED was located IVO MGRS **41S QR 7456 7386** <sup>\$33(a)(ii)</sup> at **1750DE**.

89. At approx **1720DE** 2 x INS were PID armed with RPG/PKM on a motorbike. These insurgents were <sup>\$33(a)(ii)</sup> at **1808DE** IVO MGRS 41S QR 69922 61156. The <sup>\$33(a)(ii)</sup> confirmed 1 x EKIA and 1 x EWIA. The EWIA was recovered by another MAM and moved to a compound IVO MGRS 41S QR 69934 60947. No civilian casualties or damage to civilian infrastructure occurred during this engagement.

90. During POD  $\overset{s33(a)}{_{Mii}}$  elms from TF66-B( $\overset{s33(a)(ii)}{_{Mii}}$  attempted to insert into an abandoned compound to interdict INS attempting to engage the TF66-B( $\overset{s33(a)(ii)}{_{Mii}}$ . During infill,  $\overset{s33(a)(ii)}{_{Mii}}$  at 0730DE. The element continued on with a patrol route throughout the morning.

91. At **0545DE** a patrol from the TF66-B( $s^{33(a)(ii)}$  was conducted IVO the IED site  $s^{33(a)(ii)}$  at **03 1750DE**. The intent was to ensure all LNs were aware of the IED location and that the road was still not safe for foot or vehicle travel. At **0615DE** the area was secured  $s^{33(a)(ii)}$  to determine whether the IED site had been altered through POD 03/04 Nov. The site had not been altered overnight -  $s^{33(a)(ii)}$  2 x mortar rounds which were exposed, NFTR.

92. At **0630DE** <sup>\$33(a)(ii)</sup> IVO the NE side of the belly button feature for an operation to recover / exploit a repeater used for targeting CF and tgt spotter locs. During this operation, no spotters were ID and the repeater was successfully recovered IVO MGRS **41S QR 69341 68360** <sup>\$33(a)(ii)</sup>.

93. The 2 x antennas for the INS retrans were located approx 50 meters apart. The antennas consisted of an up turned umbrella metal skeleton, minus the fabric that were attached to sticks. The antennas led to a box by a coax cable which was completely hidden and protected by rocks within a recess of larger rocks. The box unit which was wrapped in plastic appeared to be a



broken down ICOM of sorts. The box ran to a 12 volt heavy duty truck battery which in turn led to a solar panel.

94. The solar panel, 2 x rudimentary antennas, a set of pliers and box were retrieved and are presently in s33(a)(ii) for the chain of evidence sequence to follow. The battery and all coax cables s33(a)(ii).

95. No other repeaters were located or disrupted \$33(a)(ii)

96. At **0710DE** TF66-B(\$) departed \$33(a)(ii) IVO Zangitan after completion of \$33(a) of 1 x detainee, to conduct \$33(a)(ii) South to vic of Qudus and Shawkal. TF66-B(\$33(a)(ii) IVO MGRS 41S QR 72520 55251. \$33(a)(ii) departing to conduct the

clearance of respective areas at 1000DE.

97. The TF66-B(<sup>\$33</sup>(a)(ii) in Riyal with <sup>\$33</sup>(a)(ii) with NSTR. The occupant of the <sup>\$33(a)(ii)</sup> was identified during the Shura as a low level TB shooter by a LN. The Shura was cond d at **1100DE** with 22 older men in attendance. They asked TF66-B to leave the area - otherwise NSTR.

98. At **1000DE** TF66-B( $^{s33(a)(ii)}$  s commenced a simultaneous clearance IVO Qudus, Shawkal, Abddul Wahid and Pirew Khan. The  $^{s33(a)(ii)}$  identified and pursued suspicious individuals on motorcycles at **1100DE**. The  $^{s33(a)(ii)}$  engaged the INS after they  $^{s33(a)(ii)}$  avenue of approach. The INS returned fire and fled South discarding their motorcycles IVO compound  $^{s33(a)(ii)}$  s33(a)(ii) observed the individuals make their way to a series of compounds IVO  $^{s33(a)(ii)}$  s33(a)(ii) cleared the compound and located the INS motorcycles but were unable to locate the INS.  $^{s33(a)(ii)}$  s33(a)(ii) continued their clearance South to  $^{s33(a)(ii)}$  where the clearance was halted - NSTR.  $^{s33(a)(ii)}$  cleared their sak and re-commenced their task of Pirow Khan.

99.\$33(a)(ii)\$33(a)(ii)observed significant act IVO a fort located at MGRS 41S QR730543. At 1307DE TF66-B(\$33(a)(ii))to conduct a clearanceof the fort and compounds in that vicinity.to conduct a clearance

100. At **1330DE** TF66-B(<sup>\$33(a)(ii)</sup> began a clearance of compounds and the fort IVO MGRS 41S QR 730 542, NSTR.

101. At **1350DE** <sup>\$33(a)(ii)</sup> a significant amount of MAM movement from N to S was being observed in the N-S river bed running from MGRS 41S QR 707 575 to 41S QR 707 530.

102. At **1400DE** TF66-B( $^{s33(a)(ii)}$  clearing the village of Molla Adro Nikeh. At **1424DE**  $^{s33(a)(ii)}$  discovered a small cache in a tree at MGRS 7341 5472. The cache consisted of 2 x elec dets and qty of det cord. A thorough search of the area was conducted with NSTR.

103. During the clearance of Molla Adro Nikeh 4 x MAMs (3 x brothers and father) were questioned by  $s_{33(a)(ii)}$ . The father of the MAMs stated that he knew Mattiolah Khan well and was celebrating the upcoming EID with him. The village was described by mentors as



relatively affluent with large amounts of figs and good water reserves. Some compounds were complete with lighting and solar power.

104. At **1455DE** TF66-B(<sup>\$33</sup>(a)(ii)</sup> PID an armed spotter IVO **MGRS 74866 69779** and the PID armed spotter and confirmed 1 x EKIA.

105. At **1500DE** the TF66-B( $s^{33(a)(ii)}$ , departed  $s^{33(a)(ii)}$ , departed  $s^{33(a)(ii)}$  to conduct a patrol to search abandoned compounds and kharez systems to the N of Kenjakak and Bazek. During the patrol, it was observed that the pressure plate from the IED  $s^{33(a)}_{(ii)}$  03 Nov 10 that was left still buried in the ground had been recovered by an unkwn pers. The pressure plate could not be removed earlier by TF66-B due to  $s^{33(a)(ii)}$ .

106. TF66-B(s33(a)(ii)	conducted a s33(a)(ii		IVO the Southern FE
s33(a)(ii) . During the sea	rch s33(a)(II)	located a cache, det	tails below. TF66-B( <sup>\$3</sup>
then returned	to s33(a)(ii)		3(-
			a)

107. At 05 0545DE TF66-B(\$33(a)(ii)led patrol to the village of Safi with\$33(a)(ii)in support. Once IVO of the Safi, the patrol\$33(a)(ii)

. Throughout the patrol

normal pattern of life was observed within both sectors.

108. At 0630DE s33(a)(ii)s33(a)(ii)members indicated possible INS movement to the North of Safi. The<br/>to interdict the POI. Once the patrol s33(a)(ii)s33(a)(iii)to interdict the POI. Once the patrol s33(a)(iii)

and the POI, it was determined that they were Kuchi with NSTR. It was observed that there were a large amount of un-funded water pumps in operation. In addition, defensive stores that have been provided to the LNs, such as hesco, were used as fences to house live stock.

109. At 0800DE TF66-B(\$3departed \$33(a)(ii)to conduct a clearance of a villageIVO Mohammad Ali and at 0930DETF66-B(\$33(a)(ii)discovered a weapons cache atMGRS 41S OR 73929 56942.TF66-B(\$33(a)(ii)discovered a weapons cache at

110. At **0828DE** the TF66-B(<sup>\$33(a)(ii)</sup> collapsed <sup>\$33(a)(ii)</sup> and commenced a <sup>\$33</sup> IVO Kenjakak. 2 x teams remained behind as IVO **MGRS 41S QR 742 709.** MAMs were observed in the area however none were identified to be carrying weapons. The teams moved North and <sup>\$33(a)(ii)</sup> at **1800DE** with the remainder of TF66-B(<sup>\$3</sup> 3(a)

## 111. At **1400DE** a <sup>s33(a)(ii)</sup>

was extracted to MNBTK <sup>\$33(a)(ii)</sup>. A member involved in the IED strike on 28 Oct 10 was extracted due to the degradation of a minor shoulder injury over the previous few days.

 112. At 0800DE TF66-B elems departed \$33(a)(ii)
 to conduct a \$33(a)(ii)

 to MNBTK. TF66-B
 solution noved NE through the Tanachuy valley and TF66-B

 SE through Black Mountain pass.
 solution noved NE through the Tanachuy valley and TF66-B

113. At **0905DE** TF66-B<sup>s33(a)(ii)</sup> conducted a s33(a)(ii) on a PID INS spotter coordinating offensive action against their C/S. There was no CIVCAS or collateral damage throughout the engagement. A s33(a)(ii) identified nil



movement in the immediate impact area. However, 1 x MAM was seen moving away approx 700m from the engagement site. No further ICOM indications were received post mission from the spotter's location.

114. At **1115DE** TF66-B( $\overset{s3}{s}$  est  $\overset{s33(a)}{i}$  IVO MGRS 42S TA 2181 7887.  $\overset{s33(a)(ii)}{i}$  then proceeded south along  $\overset{s33(a)(ii)}{s}$  to  $\overset{i}{s}$  is  $\overset{s33(a)(ii)}{i}$  IVO Wecht Baghtu/Baghtu. Upon arriving in the area, it was observed that there is \$33(a)(ii) and the mouth of the Wecht

Baghtu valley.

115. At **1246DE**, <sup>\$33(</sup> supporting the TF66-B(<sup>\$3</sup> SOM located an IED IVO MGRS 41S QR 7572 5476, s33(a)(ii)

116. At 1400DE, the TF66-B(<sup>\$33(a)(ii)</sup> found a 20Kg HME PPIED IVO MGRS 42S TA 188 s33(a)(ii) then moved North s33(a)(ii) . The IED s33(a)(ii) 539 s33(a)(ii) with the remainder of the C/S. TF66-B rrived back at MNBTK at 1606DE.

117. Once all TF66-B(<sup>\$33(a)(ii)</sup> to MNBTK arriving at 1605DE.

118. At 1925DE TF66-B<sup>\$3\$33(a)(ii)</sup> North to MNBTK. <sup>3(</sup>

119. At **2020DE** one of the TF66-B(<sup>\$33</sup>(a)(ii)) its wheels out of alignment. At 2048DE veh mechanics \$33(a)(ii) )(ii) and re-commenced moving North to MNBTK.

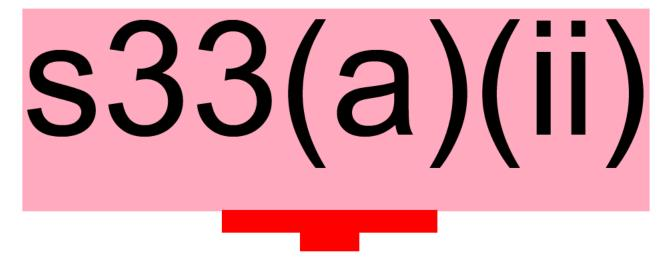
with TF66-B(<sup>s33</sup>(a)(ii) 120. At 2145DE the s33(a)(ii) to conduct s33(a)(ii) . At 2215DE s33(a)(ii) departed MNBTK.

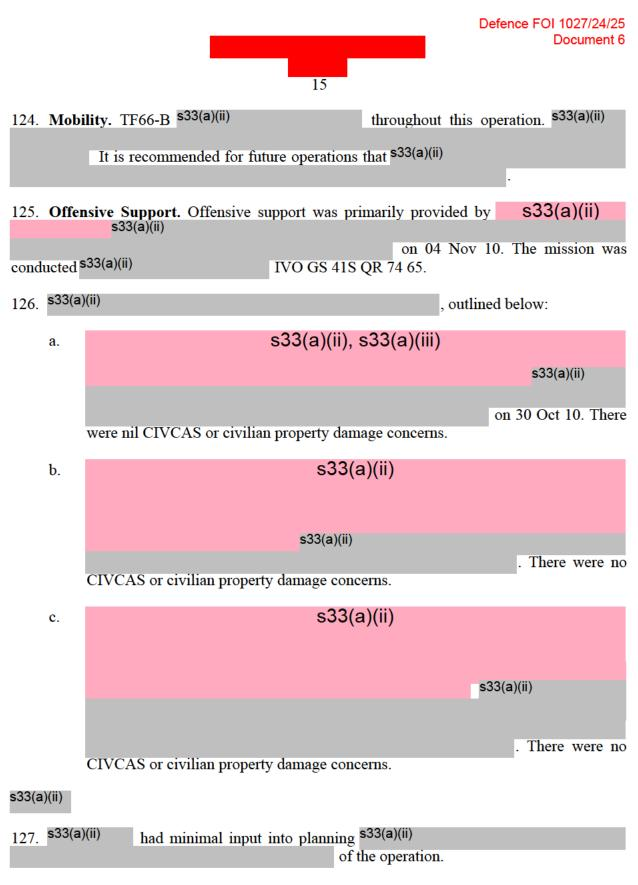
121. At 2320DE s33(a)(ii) 2340DE the \$33(a)(ii) all C/S moving back to MNBTK.

122. TF66-B(<sup>\$33</sup>(a)(ii) were complete BTW at MNBTK at 07 0020de Nov 10.

IVO MGRS 41S QR 803 885, at

**Key Enablers** 





#### Statistics

128. Statistics for Op TVSN XVII are as follows:

- a. TICs 8;
- b. IED Strike 3;
- c. IED Find <sup>s33(a)(ii)</sup>



16

- d. Detained to MNBTK 2;
- e. FWIA 3;
- f. Visually confirmed EKIA 5;
- g. Visually confirmed EWIA 1;
- h. s33(a)(ii)
- i. s33(a)(ii)
- j. s33(a)(ii)
- k. s33(a)(ii)
- l. MEDCAP conducted 1; and
- m. s33(a)(ii)

# Legal

129. There were no legal issues that arose during OP TVSN XIX.

# OC TF66 B Comments

130. Throughout the conduct of this operation  ${}^{s33(a)(ii)}$ . In addition to this  ${}^{s33(a)(ii)}$ . Although there were 8 TICs, there appeared to be less coordination then when the FE was last in this area. It is possible that a number of commanders have departed for winter with the main effort for remaining INS being IED placement. The most significant area of INS activity remains in Gumbad. INS staged from this area to engage the FE to the north IVO Naveh. Kenjakak would be an excellent location  ${}^{s33(a)(ii)}$ . The village is permissive however would severely impact on INS FoM into Gumbad from the north.

Prepared by:	MAJ s47F	, OC TF66 B, <sup>\$22</sup>	Nov 10
Released by:	LTCOL s47F	, CTF66, <sup>s22</sup>	Nov 10

## **Distribution:**

CJTF633 SOCAUST SOTG PSOs SOTG SOLOs SOHQ OPS CELL S3 2 CDO REGT (Through SOHQ)

